# ATHLETICS CANADA ROAD RACE MEASUREMENT CERTIFICATE

## **Race Information**

Name of the course	
Certificate number Dista	ince Race date
City	Province
Race contact name	Race contact email
Course Information	
Start elevation	Finish elevation
Elevation change	Percent separation
Measurer Information	
Measurer name	
Measurement date	Expiry date
Official Notice	
Based on examination of data provided by the above named measurer, the course described above and in the map attached is hereby certified as reasonably accurate in measurement according to the standards adopted by the <b>Road Running Technical Council</b> . If any changes are made to the course, this certification becomes void, and the course must then be recertified.	
Validation of Course	
In the event a <b>National Open Record</b> is set on this course, or at the discretion of <b>Athletics Canada</b> , a validation remeasurement may be required to be performed by a qualified measurer. If such a remeasurement shows the course to be short, then all pending records will be rejected and the course certification will be cancelled.	
As Nationally Certified by  Paul T.B. Adams	
Signature of certifier	Date

Any inquires regarding this certificate should be directed to coursemeasurement@athletics.ca





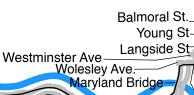
# Athletics Canada Certified MB-2024-019a-PTBA

Certification Expires 2033-12-31 ATHLETICS CANADA









Guelph St.

<sub>1Dorchester</sub> Ave.



Lyndale Dr.

Kingston Row-

South Dr.

-Granite Wav

-Eastgate

Furby St. Academy Rd.

-Middlegate

Jubilee Ave.

Point Rd

Start-



∠Rosewarne

Assiniboine River

Access bicycle path in Assiniboine Park from Park Blvd to curb cut at Corydon Ave.

anark St. Wellington Cres. Lamont Blvd Wellington Cres. S. Nanton Blvd -Handsart Blvd Corvdon Ave

### Road restrictions: full road access unless otherwise stated below

From start, proceed east on Chancellor Matheson Rd. in the westbound lanes

University Cres. proceed north in the southbound lanes until the last break in the median at the gas station. Curb lane of **Pembina Hwy**, up to the Abinojii Mikinah exit. Full road on the exit up to Abinojii Mikanah, Curb lane and paved shoulder of **Abinoiii Mikanah** from Pembina Hwy exit to River Rd.

Southbound curb lane of **Dunkirk Dr.** from St. Vital Rd to the Kingston Row exit.

Southbound curb lane of **St Mary's Rd.** from Rosewarne to Lyndale Dr.

Southbound curb lane (and turning lanes) on Main St. from Lyndale Dr. to Assiniboine Ave.

Assiniboine Ave.: Full road up to Garry St., use the bike path from Garry to Kennedy. Southbound curb lane on Maryland St. Westbound curb lane of Wellington Cres. from Academy Rd. to the median. Westbound lanes, north side of the median of **Wellington Cres**, from Harrow to Lamont, Use the **bike** path in Assiniboine Park from Park Blvd, past The Leaf, to Corydon Ave.. Westbound curb lane of

Corydon Ave. Easbound lanes of Wellington Cres. from Lamont to Guelph. Southbound curb lane of **Pembina Hwy** from Harrow to the overpass exit


Eastbound lanes on **Jubilee Ave.** from the overpass exit to Pembina Hwy

Northbound curb lane of **Pembina Hwy.** from Jubilee to Point Rd.


Northbound curb lane of **Pembina Hwy** from Crescent Dr. to University Cres.

Northbound lanes of **University Cres.** until first break in the median at the gas station

Southbound lanes of University Cres. up to the stadium bus loop entrance.







Laurent Lacroix WA/ AIMS Grade A and Chris Walton May 20, 27, 31 and June 7 and 9, 2024 Modified by Laurent Lacroix and Chris Walton May 11, 22, 25 and 28, 2025

