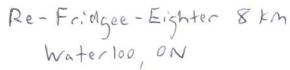
ATHLETICS CANADA ROAD RACE MEASUREMENT CERTIFICATE

Race Information

| Name of the course | | |
|--|------------|--------------------|
| Certificate number | Distance _ | Race date |
| City | | Province |
| Race contact name | | Race contact email |
| Course Information | | |
| Start elevation | | Finish elevation |
| Elevation change | | Percent separation |
| Measurer Information | | |
| Measurer name | | |
| Measurement date | | Expiry date |
| | | |
| Official Notice | | |
| Based on examination of data provided by the above named measurer, the course described above and in the map attached is hereby certified as reasonably accurate in measurement according to the standards adopted by the Road Running Technical Council . If any changes are made to the course, this certification becomes void, and the course must then be recertified. | | |
| Validation of Course | | |
| In the event a National Open Record is set on this course, or at the discretion of Athletics Canada , a validation remeasurement may be required to be performed by a qualified measurer. If such a remeasurement shows the course to be short, then all pending records will be rejected and the course certification will be cancelled. | | |
| | | |
| As Nationally Certified by | | |
| Paul T.B. Adams | | |
| Signature of certifier | | Date |

Any inquires regarding this certificate should be directed to coursemeasurement@athletics.ca

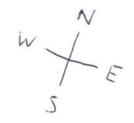


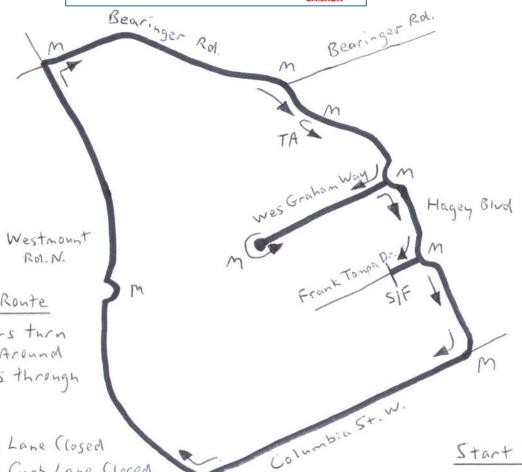


Athletics Canada Certified ON-2022-042-PTBA

Certification Expires 2032-12-31







RUNNERS PATH - Shortest Ronte At start of race, runners turn

North on Hagey to Turn Around

Point, then follow Arrows through

Frank Tompa.

Frank Tompa-Closed Masey Blod - Southbound Lane Closed Columbia St. - Westbound Carb Lane Closed Westmount Rd-rnn on Pared Bike Path Bearinger Ral-run on Pared Bike Path

Wes Graham Way - Closed

M= Marshall

Start / Finish Line

on Frank Tompa Dr., 2.707m West of East Edge of Drain at Entrance to Gravel Parking Lot.

Turn Around Roint

on Hagey Blvd., 2.2277 m North of Fire Hydrant at Hydro Tower South of Bearinger Rd.