ATHLETICS CANADA ROAD RACE MEASUREMENT CERTIFICATE

Race Information

Name of the course		
Certificate number	Distance	Race date
City	Province	
Race contact name	Race contact	temail
Course Information		
Start elevation	Finish elevati	ion
Elevation change (m/km)	Percent sepa	aration
Measurer Information		
Measurername		
Measurement date	Expirydate _	
Official Notice		
Based on examination of data provided by the above named measurer, the course described above and in the map attached is hereby certified as reasonably accurate in measurement according to the standards adopted by the Road Running Technical Council . If any changes are made to the course which results in a course that is less than the stated distance, this certification becomes void, and the course must then be re-certified.		
Validation of Course		
In the event a National Open Record is set on this course, or at the discretion of Athletics Canada , a validation remeasurement may be required to be performed by a qualified measurer. If such a remeasurement shows the course to be short, then all pending records will be rejected and the course certification will be cancelled.		
As Nationally Certified by Servard orway		
Signature of certifier		Date

Any inquires regarding this certificate should be directed to coursemeasurement@athletics.ca



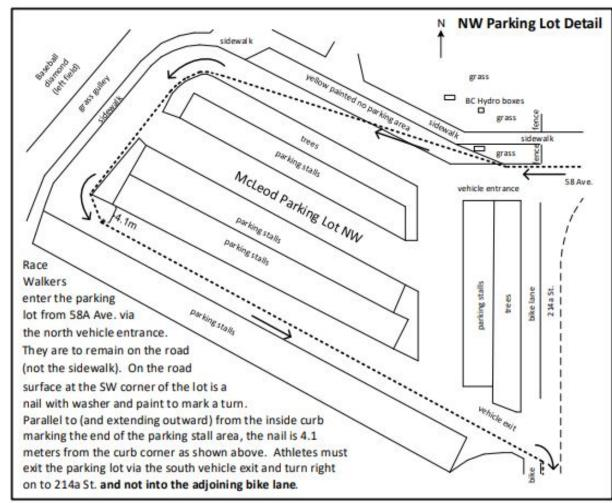
2023 Bell Canadian Track and Field Championships 10K / 20K Race Walk

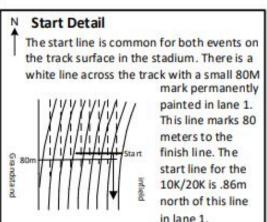
Athletics Canada Certified BC-2023-017-BDC

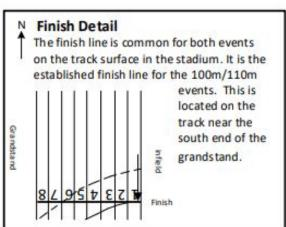


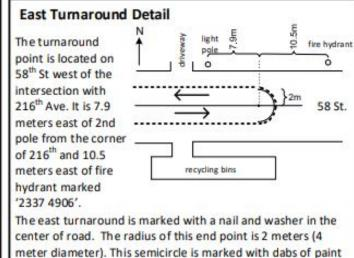
Certification Expires Dec 31/2032

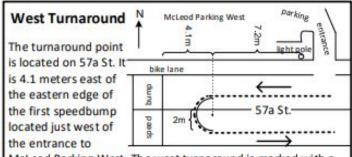












McLeod Parking West. The west turnaround is marked with a nail and washer in the eastbound lane (.5 meters south of the middle of the road). The radius of this end point is 2 meters (4 meter diameter). This semicircle is marked with dabs of paint along its circumference.

Map page 2 of 2

along its circumference.

Athletics Canada Certified
BC-2023-017-BDC

Certification Expires Dec 31/2032