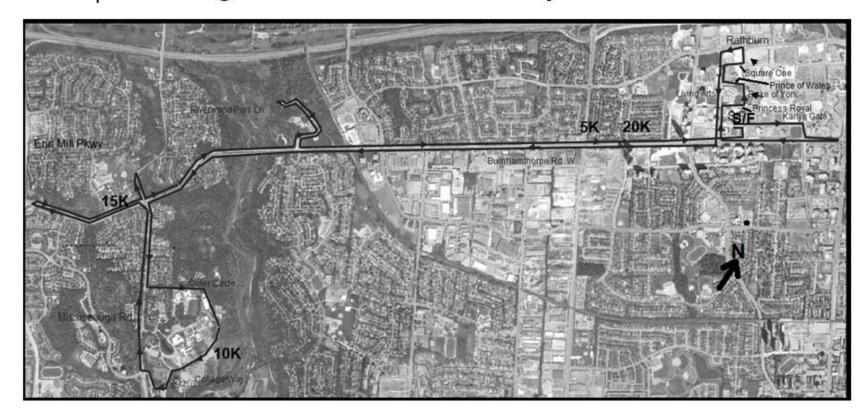




INTERNATIONAL MEASUREMENT CERTIFICATE

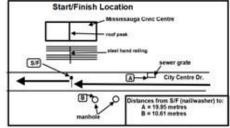
Name of Race		Distance
Location		Country
Date of Race	Date of Measurement	Elevation Change
Separation % of race distance		
Name(s) of the measurer(s)		World Athletics – AIMS Grade
Country	Certificate Number	Expiry Date
International Measurement Administrator		Registered On
Signed Bernar onway		In cooperation with
This certificate certificate certifies that the length of the above road race has been established by an accred with a "Jones Counter". It remains valid for 5 years subject to the course defined in the full measurememnt re however minimal, will nullify this Certificate and require a new measurement to be undertaken. Possesion of the	port submitted by the measurer being unchanged in any way. Any modifications to the course,	AIMS The home of world running" Association of International Marathons and Distance Races

Mississauga Half Marathon Route Map and Schematics - 2024











Map page 1 of 2

Map page 2 of 2

Mississauga Half Marathon

CAN-2024-038

Start/Finish - on **City Center Drive** - in front of the **Mississauga Civic Centre**, in line with the **Centre's roof peak** – go east on City Center Dr. using entire road to

Kariya Gate and turn right using entire road but going to

Burnhamthorpe Rd.West – turn left in to westbound lanes, using all lanes EXCEPT for the westbound curb lane beside the median to the

Turnaround - located about 25 metres west of Hurontario Rd. –go around the turnaround in to the westbound lane beside the median and continue in this lane on Burnhamthorpe Rd. West and when past Kariya Gate gradually moving in to south curb lane to

Living Arts Dr. - then turn right on to northbound curb lane to

Princess Royal Dr. – turn right (east) on to eastbound lane and at the end of the median bear left to

Duke of York Blvd. - turn left (north) in to southbound curb lane to

Prince of Wales Dr. - and turn left (west) and use entire road to

Living Arts. Dr. - and turn right in to northbound curb lane to

Square One Dr. - turn east and go north side of island to

Duke of York Blvd.- turn left in to southbound curb lane to

Rathburn Rd. W. - turn left in to eastbound curb lane to

Living Arts. Dr. - and take the tangent to the southbound curb lane to

Burnhamthorpe Rd. W. - and cross to the median westbound lane and go to

Mississauga Road - turn left in to the northbound lane to

Outer Circle – turn left and use the entire road continuing on Outer Circle around the University of Toronto Mississauga campus to

The College Way – turn left and use entire road as it goes south and then turning west staying in the curb lane and head north keeping to the right side of the road and into northbound turning lane at

Missississauga Rd. – crossing the Mississauga Rd. to the southbound lane and then going right (northin the southbound lane to

Burnhamthorpe Rd. West – then cross the intersection and to the westbound lane - staying in the lane beside the southside median to the

Turnaround - about 50 metres east of Erin Mills Parkway – go around the turnaround and go east in the curb lane and continue in this lane to

Mississauga Rd. – turn left in to southbound lane and proceed north to the manhole cover (about 11 metres south of Woodchuck Ln. and go around the manhole in to the northbound lane and proceed back to

Burnhamthorpe Rd. W

est - go east in the north curb lane to

Riverwood Park Ln. – turn left in to southbound lane, and continue to the front the mansion, circling clockwise around the circular garden and continue in to the northbound lane to

Burnhamthorpe Rd. West – turn left in to the curb westbound lane and continu east to

Duke of York Boulevard - turn left in to the southbound curb lane to

City Center Dr. - then turn left and proceed to the Start/Finish

Hurontario St. Turnaround



10 km. - on Outer Circle - 3 metres south of fire hydrant - across teh road from the CENTRAL UTILITIES PLANT





15 km. - on Burnhamthorpe Rd. West-about 70 m. east of bridge - 4 m. east of cement light pole



20 km. - on Burnhamthorpe Rd. West-12 metres east of Elora Drive.

